

Key

District Boundary

Watercourses

-- Ridgelines

Character

Central Claylands

Fen Margin

Grafham Water

Nene Valley

Northern Wolds

Ouse Valley

South East Claylands

Southern Wolds

The Fens

Wind turbines

TurbineHt

- <30¹
- o 30 69m
- 70 99n
- 100 129m
- 130 c.150m

Neighbouring Existing & Proposed Turbines

- ♦ <30m
- ♦ 30 69m
- ♦ 70 99m
- ♦ 100 129m
- ♦ 130 c.150m

Contours

- -3 20m
- ____ 20 40m
- 40 60n
- 60 80m
- 00 100111
- 100 120m

Project HDC Wind Turbine Study

Drawing Title

Topography, Watercourses and Landscape Charatcer Areas

Drawing Number

Scale 1:100,000 @ A1

Date May 2013

Drawn

Checked JB

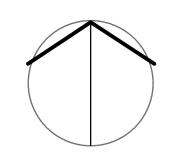
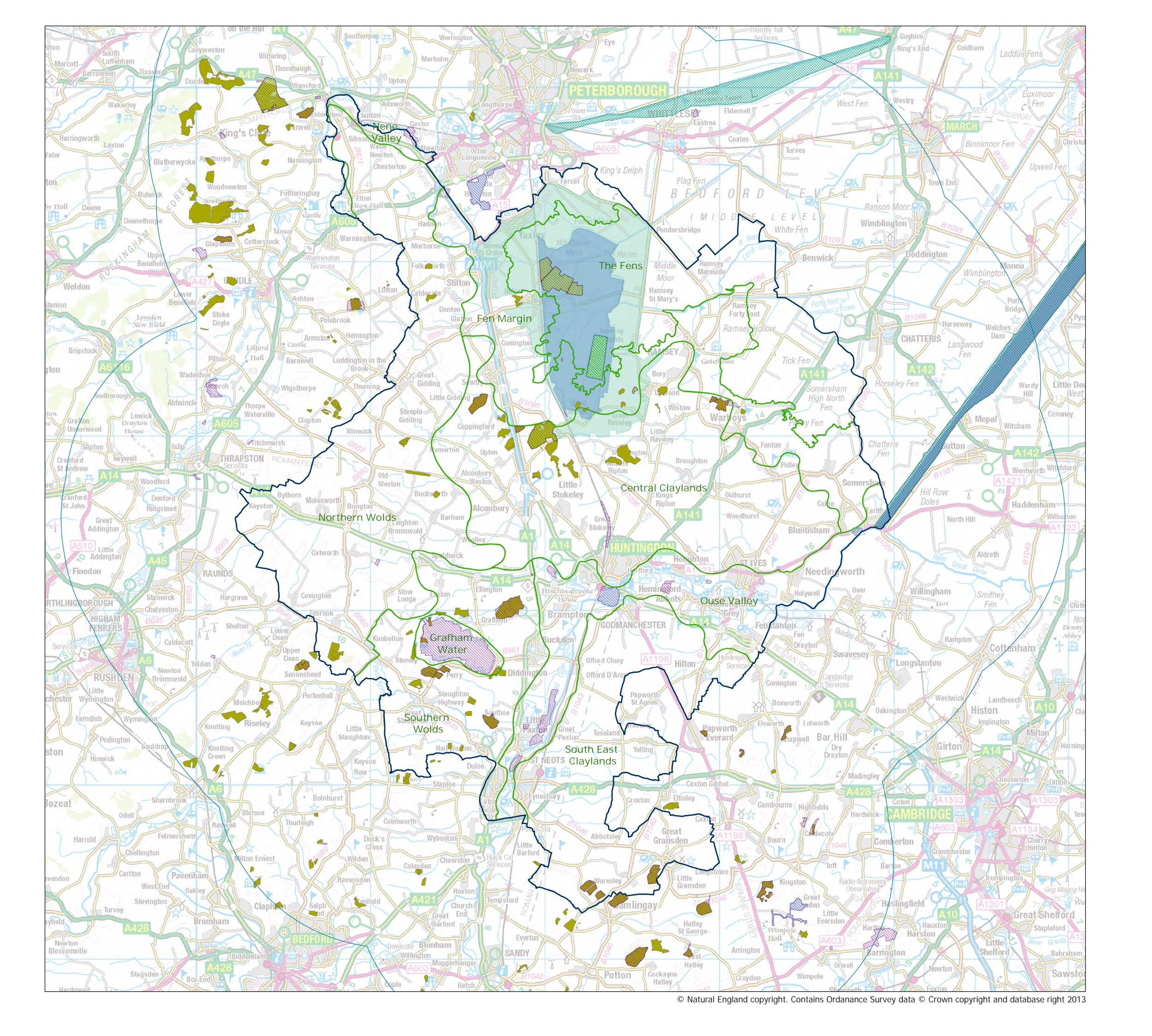




Figure 01







Project HDC Wind Turbine Study

Drawing Title

National Biodiversity Designations

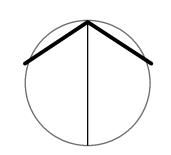
Drawing Number Figure 02

Scale 1:100,000 @ A1

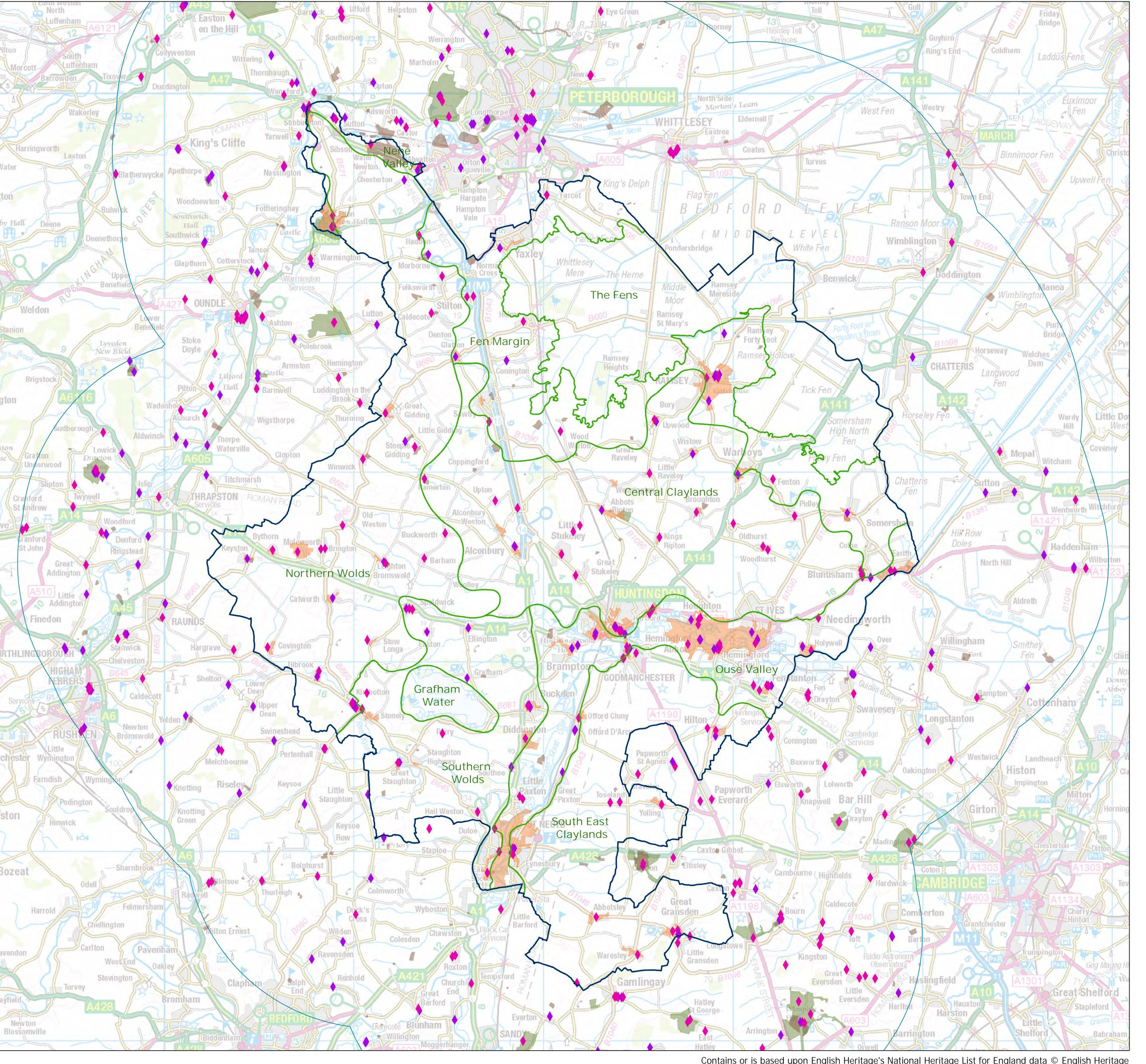
Date May 2013

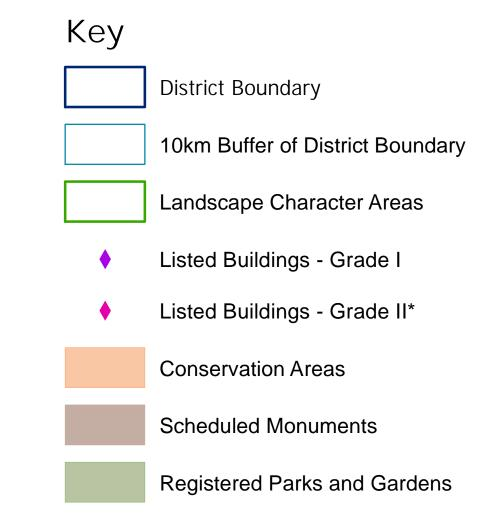
Drawn

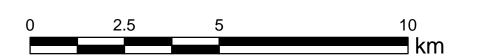
Checked JB











Project HDC Wind Turbine Study

Drawing Title

Cultural Heritage

Drawing Number Figure 03

Scale 1:100,000 @ A1

Date May 2013

Drawn

Checked JB

